

#### DOC / NOAA / OAR National Severe Storms Laboratory

#### 2021 NSSL Science Review *Observations and Analysis*

Part I of Fieldwork and Analysis Overview Erik Rasmussen, NSSL Research Scientist, FOFS





# **Field Work Addresses NSSL's Mission**





浴

킔

औ

x

哭

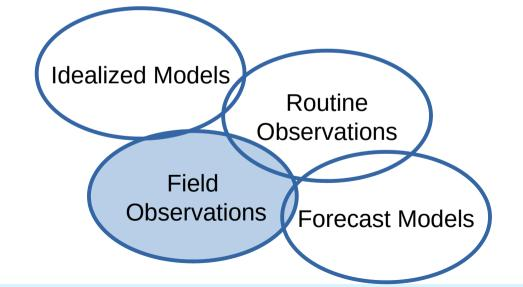
Ġ

X

പ്

**NSSL mission**: Conduct <u>fundamental research</u> to advance our <u>understanding</u> of <u>processes</u> associated with severe convective storms

We use a variety of tools and synergistic approaches to generate new knowledge...



### Field Research Leadership



- NSSL scientists continue the tradition of leadership roles on field projects related to our mission.
- We design and improve instruments, *deploy* them, and use the data in internal and collaborative research.





2016-19 2022-23 (PERiLS)



2018





킔

जौ

x

明

12

į.

X

#### Research Collaborations in Field Work





ð

큉

औ

K)

哭

Ş

気熱

. The second se

X

### Introductions



#### 1. Tornadoes



#### 2. Storm Electrification and Microphysics



Dr. Vanna Chmielewski

# 3. Precipitation and Flooding



Dr. J. J. Gourley



I

औ

x

明

気熱

j.

X

ď



#### DOC / NOAA / OAR **National Severe Storms Laboratory 2021 NSSL Science Review** Field Work and Analysis Tornadoes Presented by Erik Rasmussen, Research Scientist, FOFS





## What we do in tornado field work... don't







ž

큉

्रौ

K)

哭

Ş

51 Sales

÷

X

ඊ

Review



#### What we do in tornado field work...

- Develop hypotheses
  - Detailed plans
- Multiple platforms with collaborative coordination

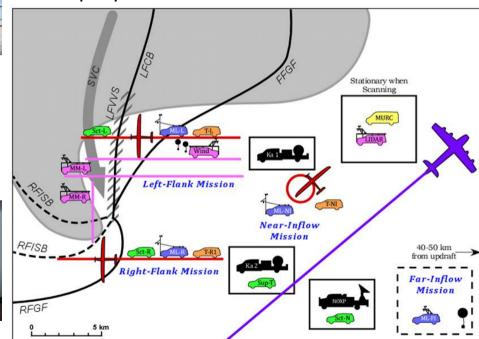














큉

औ

x

哭

Ş

E Sta


j.

X

ඊ

#### Knowledge to improve forecasts and warnings





# Low-level inflow through the forward flank acquires more spin

What were initial environmental conditions? What is role of precipitation?

Air turns toward updraft in a "streamwise vorticity current" What is role of rain/hail/cooling? How much spin is generated?

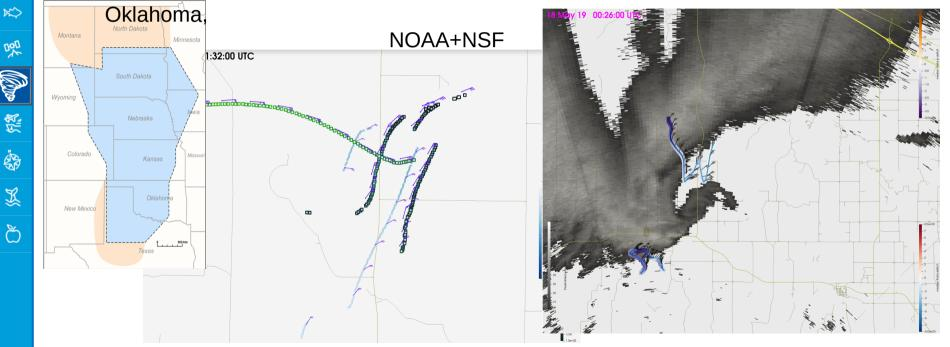
# Air turns abruptly upward into the tornado cyclone

What is role of the rear-flank downdraft? How intense must the low-level updraft be? Can the spin-containing air "miss" the lowlevel updraft?



## **Recent accomplishments: TORUS**

Target Observations using Radar and UAS in Supercells... 2019, **2028** boration: U. Nebraska-Lincoln, Texas Tech, U. Colorado-Boulder, U.





ž

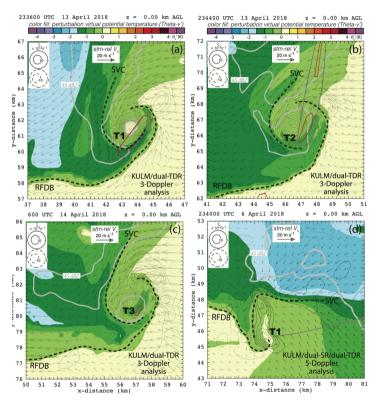
킔

औ



# **Recent accomplishments: VORTEX-SE**

- Program to understand the outsized impacts of tornadoes in the Southeast US
- Led by NSSL, involving a large number of universities and investigators
- Ongoing small field projects 2015-2019 (then COVID)
- NSSL scientist Conrad Ziegler led radar missions on NOAA hurricane hunter aircraft
- Data combined with ground-based Doppler radars





ž

킔

औ

x

贶


51 15 15

ġ,

X

പ്പ





#### Observations and Understanding Fieldwork and Analysis: Storm Electrification and Microphysics

Vanna Chmielewski, Ph.D., CIWRO Research Scientist, WRDD





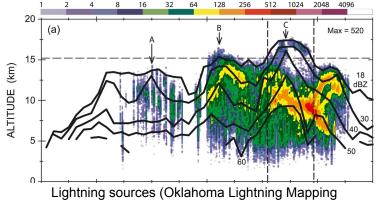
#### **Summarized Efforts**

NSSL has a history of innovative electrification and microphysical field studies improving electrification understanding.

- Seminal observations of thunderstorm electrical structures
- Key analyses of lightning's relationships to storm properties

Electrification is dependent on microphysical processes. There are still many uncertainties and limited validation datasets.

Recent efforts include testing new observation platforms and analysis techniques



Array) and radar echo top height by time



(MacGorman et al. 2017, Ortega and Waugh 2020)



ž

큉

औ

KS

明

Ş

512

-

X

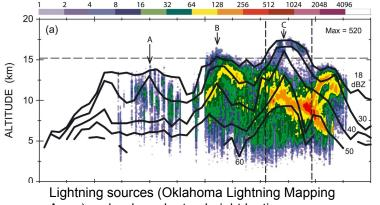
#### **Summarized Efforts**

NSSL has a history of innovative electrification and microphysical field studies improving electrification understanding.

- Seminal observations of thunderstorm electrical structures - important for understanding cloud-to-ground flashes.
- Key analyses of lightning's relationships to storm properties - important for understanding the use of lightning data.
- Electrification is dependent on microphysical processes, especially in hail-growth zones. There are still many uncertainties and limited validation datasets.

## Recent efforts include testing new observation platforms and analysis techniques

(MacGorman et al. 2017, Ortega and Waugh 2020)



Array) and radar echo top height by time





ž

큉

औ

x

明

Ş

512

÷.

X

ď

#### ž 큀 औ KS 哭 Ş 512 i de la X റ്

#### **Relevance to NSSL Mission**

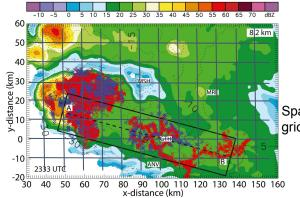
Storm electrification is part of a holistic understanding of Earth systems and weather processes.

In order to predict lightning (NSSL GSC4) we must improve the understanding of electrification.

Conversely, lightning observations portray information about storm processes which can improve forecasting and warning techniques.

Datasets collected during field campaigns provide valuable background information for simulating storms and interpreting observations.

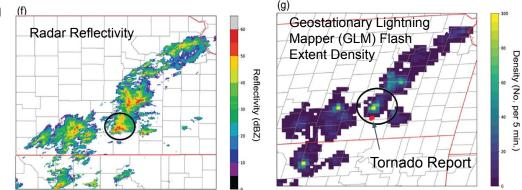
(DiGangi et al. 2020, Thiel et al. 2021)





Space-based lightning grid cell coverage

Radar and Oklahoma Lightning Mapping Array (OKLMA) analysis: secondary convection responsible for initiating lightning in anvil

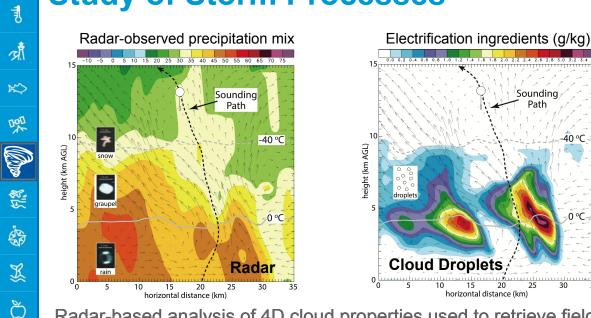


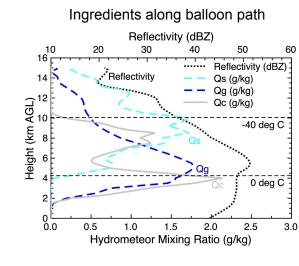
Radar and satellite analysis: intensity observed in tornadic storm



#### **Study of Storm Processes**







Radar-based analysis of 4D cloud properties used to retrieve fields which cannot be directly radar-observed throughout the storm volume or along a path.

 $\rightarrow$  Sub-freezing cloud liquid supports important graupel-ice electrification in the Mesoscale Convective System (MCS)

(Ziegler 2013a,b; DiGangi et al. 2016; Miller, Ziegler, Biggerstaff 2020)




ž

#### PASIV-imaged precipitation particles



#### **In-Situ Analyses**

Observations of precipitation particles and electric fields from balloon-borne instruments (PASIV and EFM).

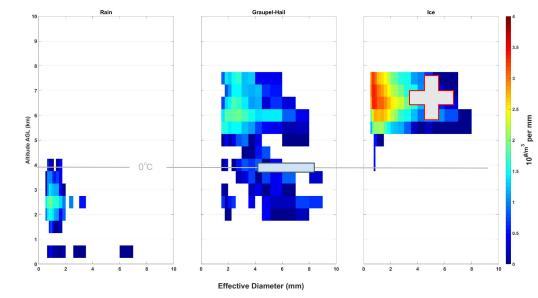


In this case negative charge corresponded with graupel, positive charge with ice.









PASIV-imaged precipitation particle concentrations

(Waugh 2016, Waugh et al. 2018, DiGangi 2019)



ž

큉

औ

KS

明

ET S

6

X

r

#### **Extensions from rich datasets**

- Electrification is influenced by cloud condensation nuclei (CCN) that seed droplets
- Ice precipitation particle histories result in distinct lightning structures
- Storm air motions contribute to lightning production
- Production of oxidants by lightning is higher than expected
- Relationships applied to other storm modes such as hurricanes

(Fierro and Mansell 2018, Blair 2021, Chmielewski et al. 2020, Chmielewski et al. 2021, MacGorman et al. 2017, Brune et al. 2021)

10

15

10

7

1000 CCN

Horizontal Distance (km)

0036 UTC

-5

Horizontal Distance (km)

15

10

15

10

Altitude (km)

Simulation

-10

Observátio

-15

-10

-20

-5

-15

Altitude (km)



ž

큉

औ

RS

哭

Ş

512

÷

X

r





Flash channel in negative charge

Flash channel in positive charge

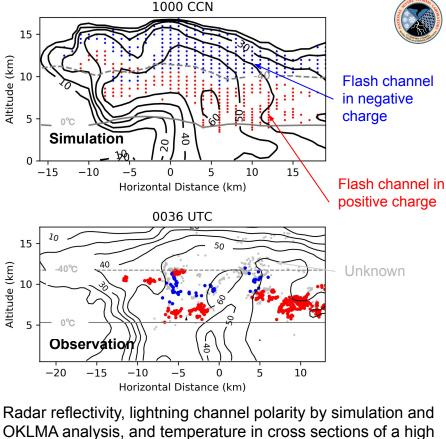
Unknown

ž

#### **Extension topics from rich**, field project datasets

- Cloud condensation nuclei (CCN)
- Ice precipitation particle histories
- Storm air motions
- Production of oxidants
- Applications in other storm modes such as hurricanes

(Fierro and Mansell 2018, Blair 2021, Chmielewski et al. 2020, Chmielewski et al. 2021, MacGorman et al. 2017, Brune et al. 2021)



precipitation supercell



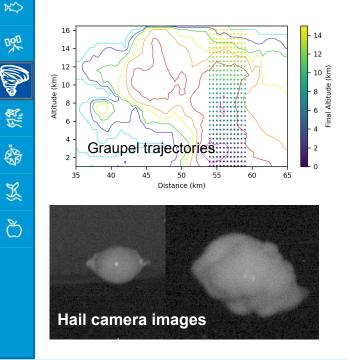
8



#### **Collaborators and Future Work**



Ongoing studies of hail growth and fall



#### **Upcoming field studies** TORUS

#### PERiLS / VORTEX-SE

- Investigate links between cloud particles, lightning, and cold pool evolution
- Optimize dataset differences for operational use

#### Storm processes field studies in development

- Stratiform cloud electrification (MILLS)
- Snow electrification (LEE)
- Summer Monsoon (CREST/TOPO)





ž

큉

जौ



#### **Observations and Understanding**

# Fieldwork and Analysis: Unique observations of rainfall and hydrologic responses

Jonathan J. Gourley PhD, NSSL Research Hydrologist, WRDD



16-19 November 2021 // Department of Commerce // National Oceanic and Atmospheric Administration // NSSL Science Review

## **Summary**

- After a wildfire has been contained, the threat of a natural hazard is not over!
- **Burn scars** are often situated in complex terrain, which challenges low-level surveillance by NEXRAD
- Quantitative observations of flash floods and debris flows are rare relative to other severe weather phenomena
- Field experiments have been conducted to collect unique observations of rainfall and hydrologic responses using **NOXP mobile weather radar** and **stream radars,** a new observing facility for NSSL







ž

큉

<u>Å</u>

 $\approx$ 

哭

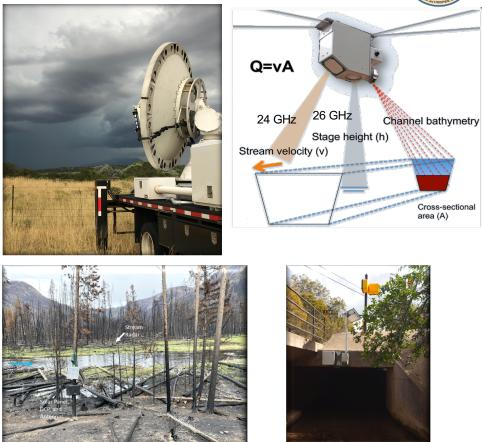
51.3 21.3

> . The second se

X

## **Relevance to NSSL Mission**

- **Mobile weather radar data** are transmitted in real time using cellular communications and images are made available to NWS forecast offices to improve situation awareness
  - Fourteen K-band **stream radars** have been deployed on burn scars and above streams that have a history of posing a flash flooding threat to downstream communities
    - Insights are incorporated into future versions of Flooded Locations and Simulated Hydrographs (**FLASH**) software, thus providing improved operational tools for NWS forecasters
- Effort directly contributes to GSC 3: Reliably predict flash flooding

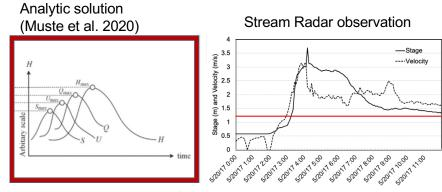


16-19 November 2021 // Department of Commerce // National Oceanic and Atmospheric Administration // NSSL Science Review



# Goals and Accomplishments (I)

- Burn scars provide a unique research opportunity to collect **rainfall-runoff behavior** for extreme hydrologic events
- A rarely observed **phase sequencing** between surface velocity and stage occurred with a major flash flooding event, validating theoretical results
- Rise in surface velocity led the stage by ~30 min, providing an early indication of an impending event
- Time series of surface velocity now regarded as a valuable indicator of a major flash flooding signature



Unsteady flow condition Date/Time (UTC



Flash flood reached the height of the stream radar and debris damaged the cables



滔

큀

<u>Å</u>

 $\approx$ 

哭

Ş

51 23

in the second second

X



# **Goals and Accomplishments (II)**

ž

큀

औ

 $\approx$ 

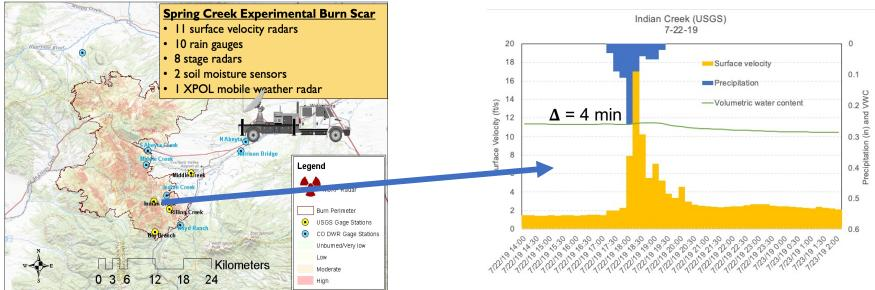
哭

Ş

月왕

. The second se

X



- In collaboration with the USGS and State of CO, deployed a **Post Wildfire Hydrometeorological Observatory** on the Spring Creek burn scar in Colorado from 2019-2021
- Most comprehensively instrumented burn scar to date
- Instruments show surface velocity response in stream closely following peak in rainfall rates



# Goals and Accomplishments (III)

ž

큉

औ

 $\approx$ 


哭

Ş

영왕

÷

X



- NOXP radar observations near storms over burn scar reveal kinematic and microphysical signatures of storms triggering debris flows
- Mid-level inflow enhanced rainfall rates and enabled storms to persist longer by sustaining updrafts



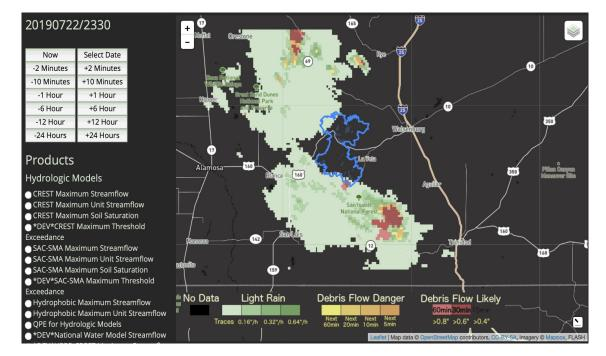
# **Future Work**

Continue to work with State partners and local communities to deploy **Post Wildfire Hydrometeorological Observatory** to help forecast storm-triggered debris flows and flash floods

Identify **rainfall-runoff signatures** using new observations of stream velocity

Use results from field observations of rainfall-runoff behavior on burn scars to adapt model parameters in **FLASH** hydrologic modeling system

Develop and transition products to the NWS





ž

큉

<u>Å</u>

x

哭

<u>13</u>

-

X

ථ

16-19 November 2021 // Department of Commerce // National Oceanic and Atmospheric Administration // NSSL Science Review